



Wireline drawing

Daer Wind Farm

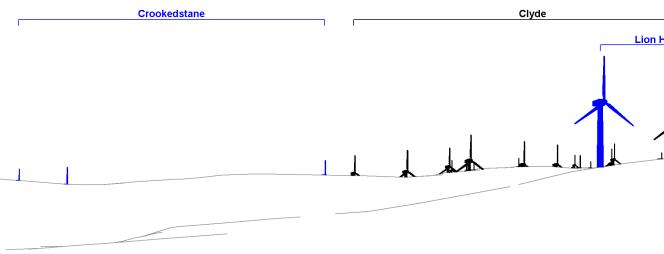
Figure 5.29b Viewpoint 13: Southern Upland Way, Daer Reservoir



Canon EOS 1ds Mk III 50 mm f1.4 Camera height: 1.5 m AGL
Date and time of photograph: 05/05/2020 13:43







Wireline drawing

Daer Wind Farm Figure 5.29c Viewpoint 13: Southern Upland Way, Daer Reservoir Operational/under construction wind farm
 Consented wind farm

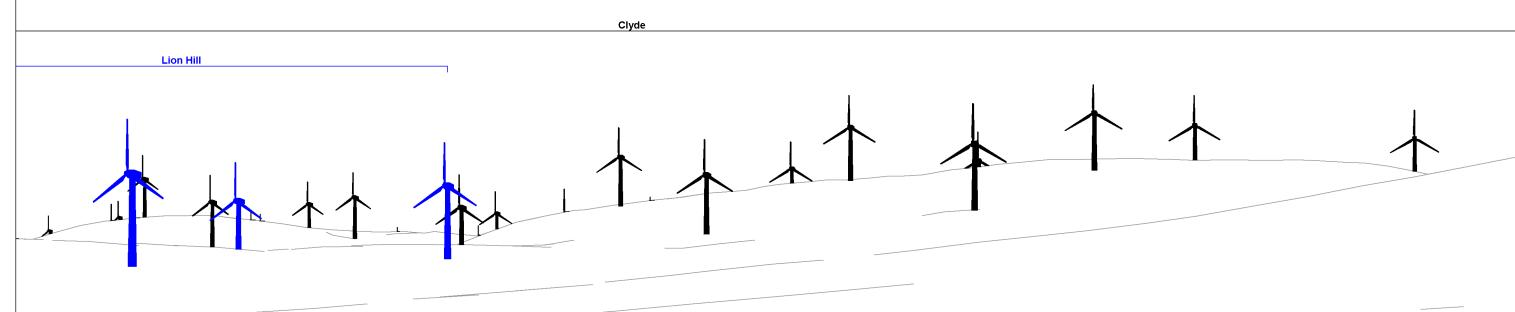


View flat at a comfortable arm's length. If viewing this image on a screen, enlarge to full screen height.

Canon EOS 1ds Mk III Camera height: 1.5 m AGL
Date and time of photograph: 05/05/2020 13:43







View flat at a comfortable arm's length. If viewing this image on a screen, enlarge to full screen height

Daer Wind Farm

Wireline drawing

 Operational/under construction wind farm Consented wind farm



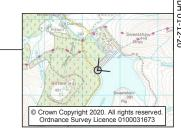
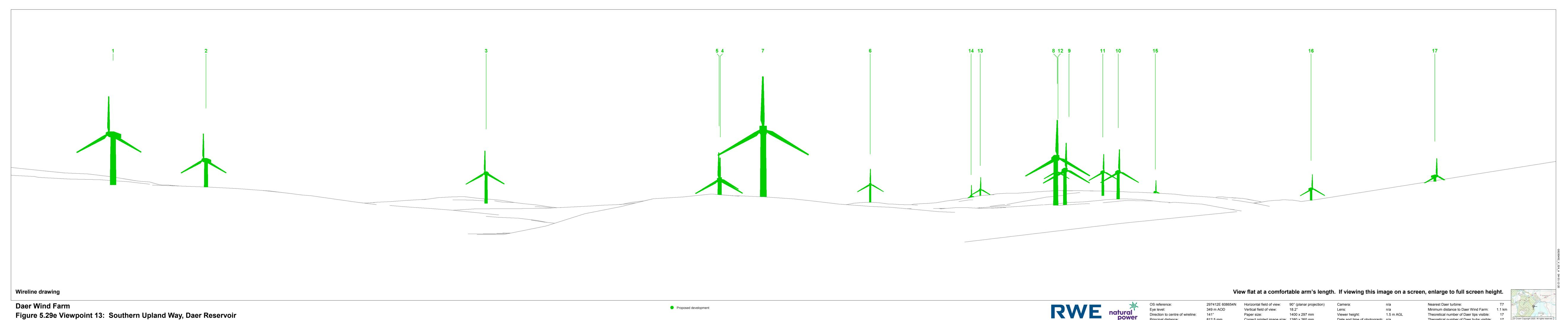


Figure 5.29d Viewpoint 13: Southern Upland Way, Daer Reservoir





Daer Wind Farm Figure 5.29e Viewpoint 13: Southern Upland Way, Daer Reservoir