

Towns of Arkwright, Charlotte, Cherry Creek, and Stockton -Chautauqua County, New York

Article 10 Application

Figure 24-4: Visually Sensitive Resources

Sheet 1 of 4: Northwest

April 2016

- Waterfall
- ★ Hamlet
- NRHP-Eligible Resource
- Wind Turbine
- ---- 115 kV Generator Lead Line
- --- Amish Trail
- ---- Earl Cardot Eastside Overland Trail
- --- Equestrian Trail
- --- Mountain Bike Trail
- Snowmobile Trail
- ---- National Rivers Inventory
- ----- Water Trail
- State Park
- NRHP-Listed Site
- Wildlife Management Area
- State Heritage Area
- School
- City/Village
- NYSDEC Land
- Local Park
- Campground
- Other Local Resources
- 5-Mile Study Area
- 10-Mile Study Area
- Town Boundary
- County Boundary

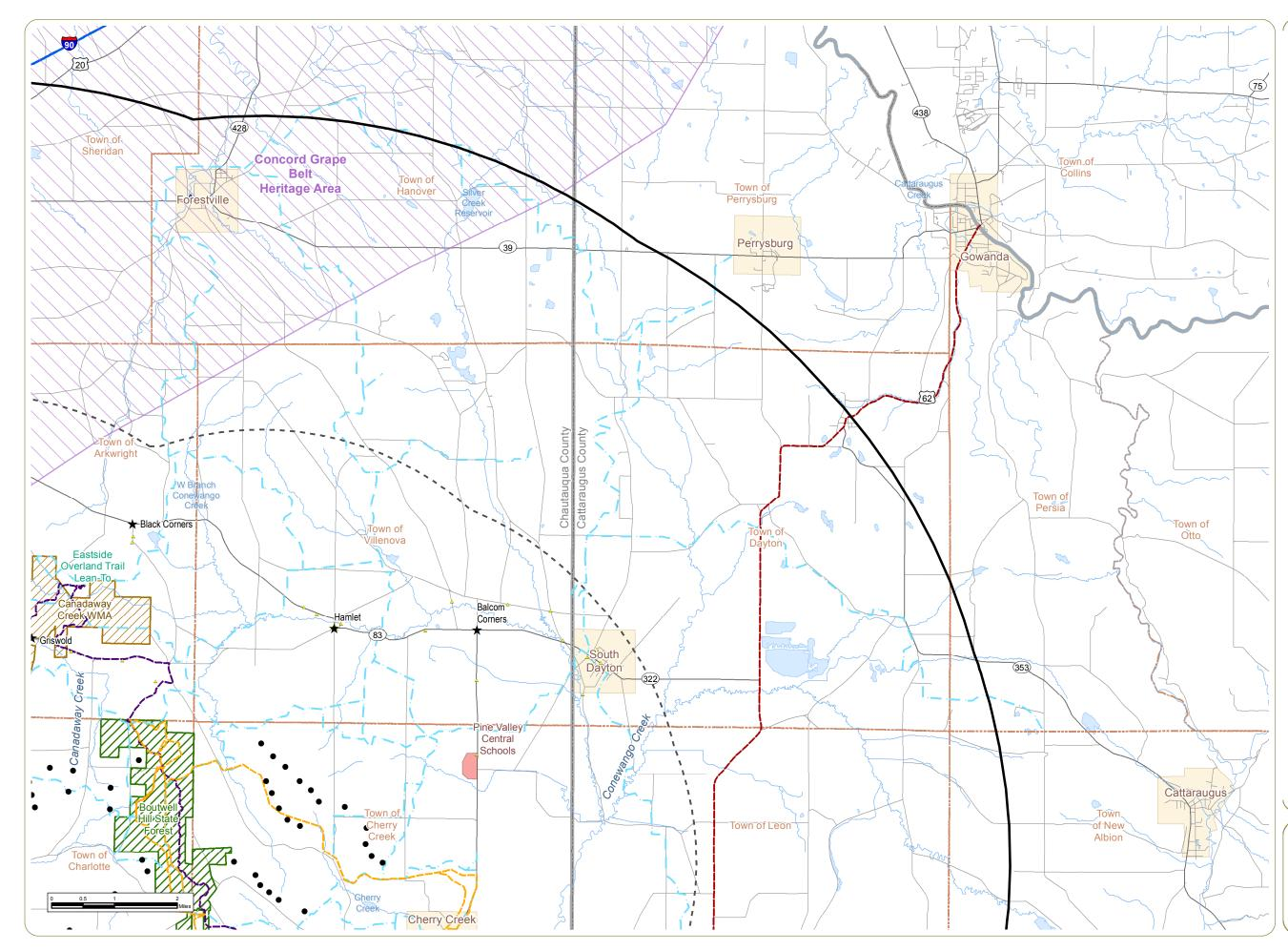
Notes:

1. Basemap: ESRI StreetMap North America, 2008.

2. This is a color graphic. Reproduction in grayscale may misrepresent the data.

everpewer





Towns of Arkwright, Charlotte, Cherry Creek, and Stockton -Chautauqua County, New York

Article 10 Application

Figure 24-4: Visually Sensitive Resources

Sheet 2 of 4: Northeast

April 2016

- Waterfall
- ★ Hamlet
- NRHP-Eligible Resource
- Wind Turbine
- ---- 115 kV Generator Lead Line
- --- Amish Trail
- ---- Earl Cardot Eastside Overland Trail
- ---- Equestrian Trail
- --- Mountain Bike Trail
- Snowmobile Trail
- ---- National Rivers Inventory
- ----- Water Trail
- State Park
- NRHP-Listed Site
- Wildlife Management Area
- State Heritage Area
- School
- City/Village
- NYSDEC Land
- Local Park
- Campground
- Other Local Resources
- 5-Mile Study Area
- 10-Mile Study Area
- Town Boundary
- County Boundary

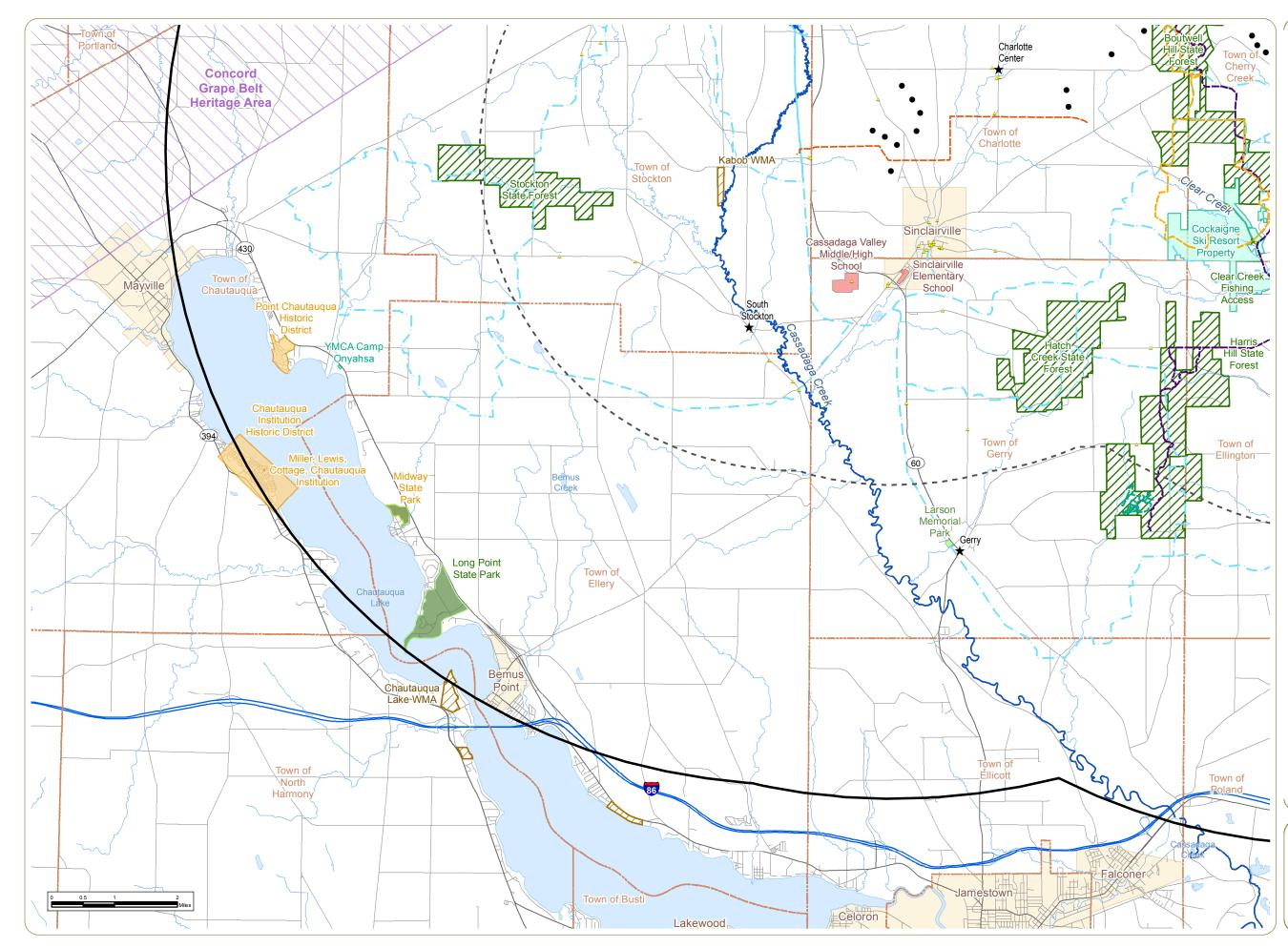
Notes:

1. Basemap: ESRI StreetMap North America, 2008.

2. This is a color graphic. Reproduction in grayscale may misrepresent the data.

everp•wer





Towns of Arkwright, Charlotte, Cherry Creek, and Stockton -Chautauqua County, New York

Article 10 Application

Figure 24-4: Visually Sensitive Resources

Sheet 3 of 4: Southwest

April 2016

- Waterfall
- ★ Hamlet
- NRHP-Eligible Resource
- Wind Turbine
- ---- 115 kV Generator Lead Line
- --- Amish Trail
- ---- Earl Cardot Eastside Overland Trail
- --- Equestrian Trail
- --- Mountain Bike Trail
- Snowmobile Trail
- ---- National Rivers Inventory
- ----- Water Trail
- State Park
- NRHP-Listed Site
- Wildlife Management Area
- State Heritage Area
- School
- City/Village
- NYSDEC Land
- Local Park
- Campground
- Other Local Resources
- 5-Mile Study Area
- 10-Mile Study Area
- Town Boundary
- County Boundary

Notes:

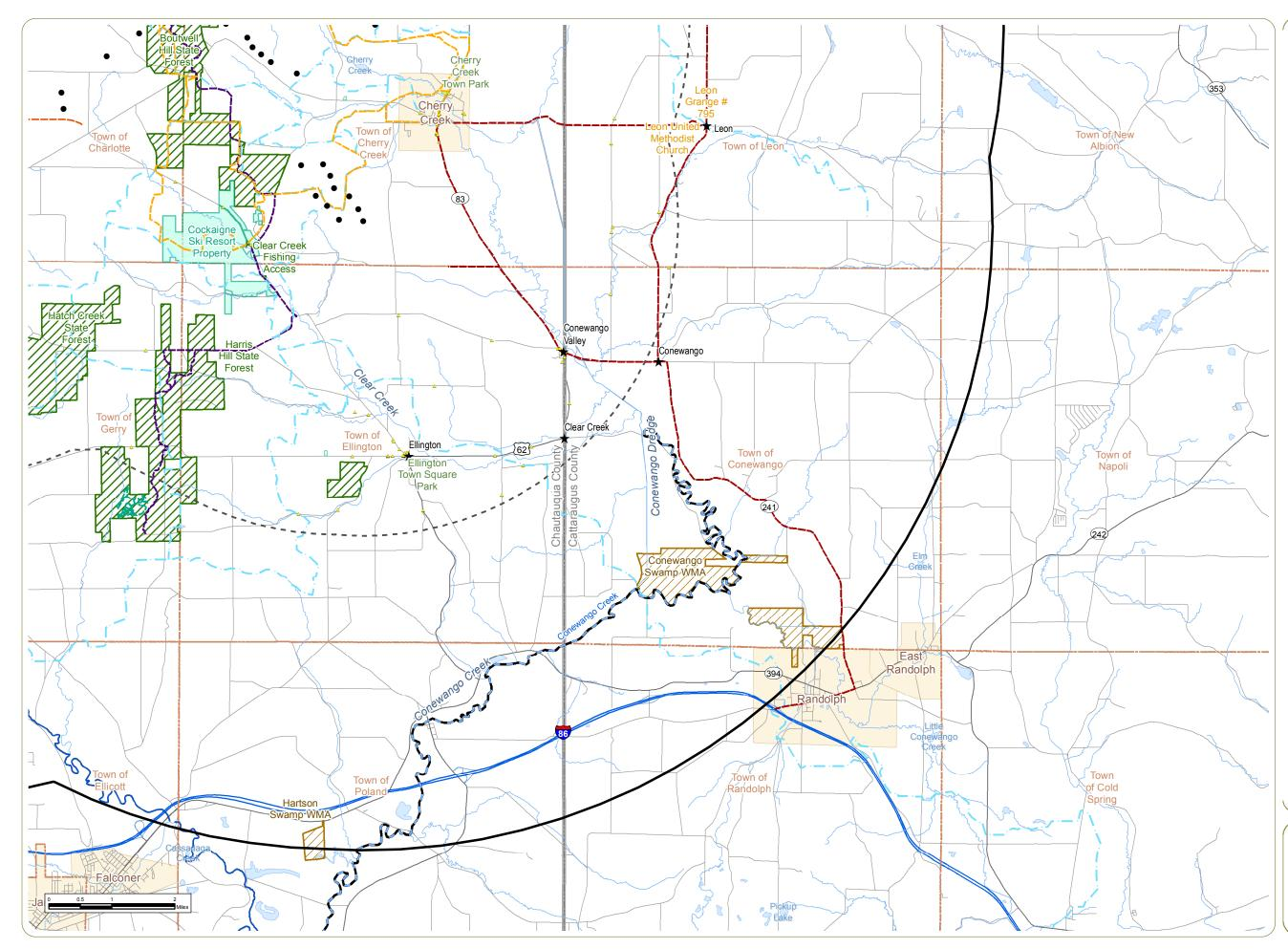
1. Basemap: ESRI StreetMap North America, 2008.

2. This is a color graphic. Reproduction in grayscale may misrepresent the data.

everpewer



www.edrdpc.com



Towns of Arkwright, Charlotte, Cherry Creek, and Stockton -Chautauqua County, New York

Article 10 Application

Figure 24-4: Visually Sensitive Resources

Sheet 4 of 4: Southeast

April 2016

- Waterfall
- ★ Hamlet
- NRHP-Eligible Resource
- Wind Turbine
- ---- 115 kV Generator Lead Line
- --- Amish Trail
- ---- Earl Cardot Eastside Overland Trail
- --- Equestrian Trail
- --- Mountain Bike Trail
- Snowmobile Trail
- ---- National Rivers Inventory
- ----- Water Trail
- State Park
- NRHP-Listed Site
- Wildlife Management Area
- State Heritage Area
- School
- City/Village
- NYSDEC Land
- Local Park
- Campground
- Other Local Resources
- 5-Mile Study Area
- 10-Mile Study Area
- Town Boundary
- County Boundary

Notes:

1. Basemap: ESRI StreetMap North America, 2008.

2. This is a color graphic. Reproduction in grayscale may misrepresent the data.

everpewer



www.edrdpc.com