



Towns of Arkwright, Charlotte, Cherry Creek, and Stockton - Chautauqua County, New York

Article 10 Application

Figure 25-6: Potential Roadway and Intersection Improvements







LOCATION 1 - STATE ROUTE 60 AT CR 72 BARD RD



LOCATION 2 - CR 72 BARD RD AT HALL RD

NOTE:

APPROXIMATE LOCATIONS ARE SHOWN FOR TRUCK TURNING MOVEMENTS. DEVELOPER NEEDS TO APPLY THE STANDARD TRUCK TURNING RADII IN ORDER TO VERIFY INTERSECTION IMPROVEMENTS REQUIRED.

150' INSIDE RADIUS, 40.8' WIDTH TO ALLOW FOR TURNING MOVEMENT



Source: C&S Companies



Cassadaga Wind Project

Towns of Arkwright, Charlotte, Cherry Creek, and Stockton - Chautauqua County, New York Article 10 Application

Figure 25-6: Potential Roadway and Intersection Improvements





LOCATION 3 - CR 72 BARD RD AT CR 77 ROOD RD



LOCATION 4 - CR 72 CASSADAGA RD AT SOUTH HILL RD

NOTE:

APPROXIMATE LOCATIONS ARE SHOWN FOR TRUCK TURNING MOVEMENTS. DEVELOPER NEEDS TO APPLY THE STANDARD TRUCK TURNING RADII IN ORDER TO VERIFY INTERSECTION IMPROVEMENTS REQUIRED.



150' INSIDE RADIUS, 40.8' WIDTH TO ALLOW FOR TURNING MOVEMENT

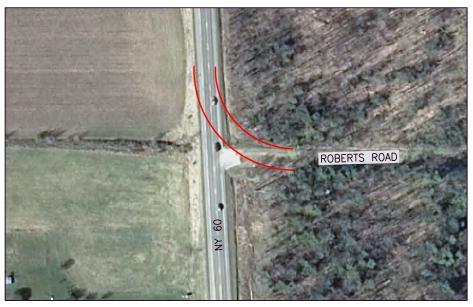
Source: C&S Companies

Cassadaga Wind Project

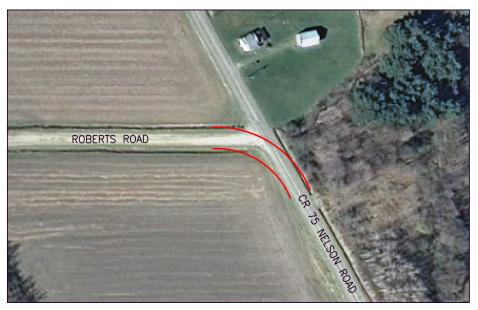
Towns of Arkwright, Charlotte, Cherry Creek, and Stockton - Chautauqua County, New York Article 10 Application

Figure 25-6: Potential Roadway and Intersection Improvements





LOCATION 5 - STATE ROUTE 60 AT ROBERTS ROAD



LOCATION 6 - ROBERTS ROAD AT CR 75 NELSON ROAD

APPROXIMATE LOCATIONS ARE SHOWN FOR TRUCK TURNING MOVEMENTS. DEVELOPER NEEDS TO APPLY THE STANDARD TRUCK TURNING RADII IN ORDER TO VERIFY INTERSECTION IMPROVEMENTS REQUIRED.



150' INSIDE RADIUS, 40.8' WIDTH TO ALLOW FOR TURNING MOVEMENT



Source: C&S Companies



Cassadaga Wind Project

Towns of Arkwright, Charlotte, Cherry Creek, and Stockton - Chautauqua County, New York Article 10 Application

Figure 25-6: Potential Roadway and Intersection Improvements

March 2016



Sheet 4 of 10



LOCATION 7 - CR 75 NELSON ROAD AT ANDREWS ROAD



LOCATION 8 - HALL ROAD AT CASSADAGA ROAD

NOTE:

APPROXIMATE LOCATIONS ARE SHOWN FOR TRUCK TURNING MOVEMENTS. DEVELOPER NEEDS TO APPLY THE STANDARD TRUCK TURNING RADII IN ORDER TO VERIFY INTERSECTION IMPROVEMENTS REQUIRED.

6

150' INSIDE RADIUS, 40.8' WIDTH TO ALLOW FOR TURNING MOVEMENT



Source: C&S Companies

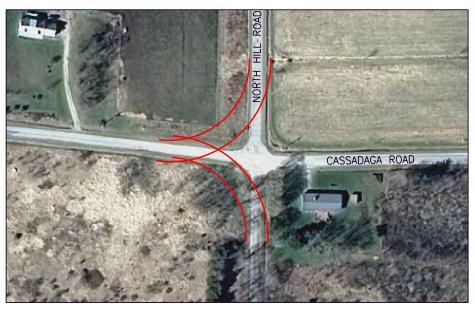


Cassadaga Wind Project


Towns of Arkwright, Charlotte, Cherry Creek, and Stockton - Chautauqua County, New York Article 10 Application

Figure 25-6: Potential Roadway and Intersection Improvements





LOCATION 9 - NORTH HILL ROAD AT CASSADAGA ROAD



LOCATION 10 - CR 77 ROOD ROAD AT COOK ROAD

APPROXIMATE LOCATIONS ARE SHOWN FOR TRUCK TURNING MOVEMENTS. DEVELOPER NEEDS TO APPLY THE STANDARD TRUCK TURNING RADII IN ORDER TO VERIFY INTERSECTION IMPROVEMENTS REQUIRED.



150' INSIDE RADIUS, 40.8' WIDTH TO ALLOW FOR TURNING MOVEMENT



Source: C&S Companies



Cassadaga Wind Project

Towns of Arkwright, Charlotte, Cherry Creek, and Stockton - Chautauqua County, New York Article 10 Application

Figure 25-6: Potential Roadway and Intersection Improvements

March 2016



Sheet 6 of 10



LOCATION 11 - COOK ROAD AT LEWIS ROAD



LOCATION 12 - MILL CREEK ROAD AT LEWIS ROAD

NOTE:

APPROXIMATE LOCATIONS ARE SHOWN FOR TRUCK TURNING MOVEMENTS. DEVELOPER NEEDS TO APPLY THE STANDARD TRUCK TURNING RADII IN ORDER TO VERIFY INTERSECTION IMPROVEMENTS REQUIRED.



150' INSIDE RADIUS, 40.8' WIDTH TO ALLOW FOR TURNING MOVEMENT



Source: C&S Companies



Cassadaga Wind Project

Towns of Arkwright, Charlotte, Cherry Creek, and Stockton - Chautauqua County, New York Article 10 Application

Figure 25-6: Potential Roadway and Intersection Improvements





LOCATION 13 - PLANK ROAD AT WEAVER ROAD



LOCATION 14 - CR 85 FARRINGTON HOLLOW ROAD AT PLANK ROAD

APPROXIMATE LOCATIONS ARE SHOWN FOR TRUCK TURNING MOVEMENTS. DEVELOPER NEEDS TO APPLY THE STANDARD TRUCK TURNING RADII IN ORDER TO VERIFY INTERSECTION IMPROVEMENTS REQUIRED.



150' INSIDE RADIUS, 40.8' WIDTH TO ALLOW FOR TURNING MOVEMENT



Source: C&S Companies

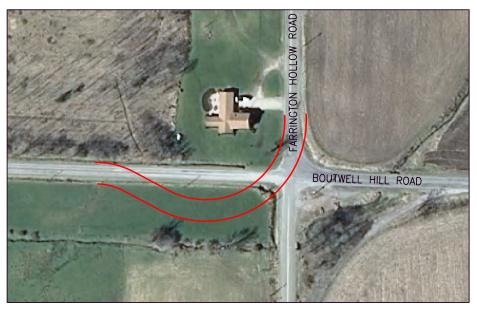


Cassadaga Wind Project

Towns of Arkwright, Charlotte, Cherry Creek, and Stockton - Chautauqua County, New York Article 10 Application

Figure 25-6: Potential Roadway and Intersection Improvements





LOCATION 15 - CR 85 FARRINGTON HOLLOW ROAD AT BOUTWELL HILL ROAD



LOCATION 16 - BOUTWELL HILL ROAD AT CLELAND ROAD

NOTE:

APPROXIMATE LOCATIONS ARE SHOWN FOR TRUCK TURNING MOVEMENTS. DEVELOPER NEEDS TO APPLY THE STANDARD TRUCK TURNING RADII IN ORDER TO VERIFY INTERSECTION IMPROVEMENTS REQUIRED.



150' INSIDE RADIUS, 40.8' WIDTH TO ALLOW FOR TURNING MOVEMENT



Source: C&S Companies



Cassadaga Wind Project

Towns of Arkwright, Charlotte, Cherry Creek, and Stockton - Chautauqua County, New York Article 10 Application

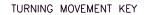
Figure 25-6: Potential Roadway and Intersection Improvements

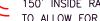




LOCATION 17 - CR 66 THORNTON ROAD AT CLELAND ROAD

APPROXIMATE LOCATIONS ARE SHOWN FOR TRUCK TURNING MOVEMENTS. DEVELOPER NEEDS TO APPLY THE STANDARD TRUCK TURNING RADII IN ORDER TO VERIFY INTERSECTION IMPROVEMENTS REQUIRED.





150' INSIDE RADIUS, 40.8' WIDTH TO ALLOW FOR TURNING MOVEMENT



Source: C&S Companies



Cassadaga Wind Project

Towns of Arkwright, Charlotte, Cherry Creek, and Stockton - Chautauqua County, New York Article 10 Application

Figure 25-6: Potential Roadway and Intersection Improvements



